Durham Region Discovery Guide

Find







1. Banjo Cider 2. Slabtown Cider Co.

3. Applewood Farm & Winery

4. Two Blokes Cider

5. Ocala Winery & Orchards

6. Geissberger Farmhouse Cider

7. Archibald's Orchards & Winery



Explore our craft cideries. **DurhamTourism.ca/AppleAdventure**








Frenchman's Bay, Pickering





Butchie's, Whitby. Find more great places to eat in the Whitby Food Guide











Sea Salt Seafood Cafe, Ajax Lavender-Blu, Seagrave.
Find this stop on the
Sideroads of Scugog






Victoria Fields Park, Whitby

Canadian Automotive Museum, Oshawa



Discovery Guide



Station Gallery,
Whitby



Port Restaurant,
Pickering









Mississaugas of Scugog Island First Nation Pow Wow, Scugog Island





Open Studio Art Café, Pickering Nautical Village

Playdium, Whitby ▼







Downtown Port Perry





21

Harvest Dinner at the W. Galen Weston Centre for Food, Whitby



20 Durham Region Discovery Guide



Thermëa spa village, Whitby

Crave Doughnuts, Whitby



Brimacombe ski resort, Orono V



Durham Region

Discovery Guide


Roam Coffee, Downtown Bowmanville



Reptilia, Whitby







Tyrone Mills, Bowmanville. Find them on 'A Country Path' in Clarington

BATL Axe Throwing,
Pickering



The Robert McLaughlin Gallery, Oshawa



6 Durham Region

Discovery Guide

27



The Sunflower Farm, Beaverton



Villa Vida Loca Market, Sunderland

Find both of these locations on the Backroads of Brock







Palmer Park on the shores of Lake Scugog, Downtown Port Perry





Welcome to Durham Region

where urban excitement meets country charm. Durham Region is located on land that has long served as a site of meeting and exchange among the Mississauga Peoples, and is the traditional and treaty territory of the Mississaugas of Scugog Island First Nation and all territories covered under the Williams Treaties.

Located just east of the City of Toronto, Durham Region is comprised of the City of Pickering, Town of Ajax, Town of Whitby, City of Oshawa and Municipality of Clarington along the shores of Lake Ontario, as well as the three northern municipalities of Durham Region: the townships of Brock, Scugog and Uxbridge.

Start planning your trip at www.DurhamTourism.ca

Follow us @ DurhamTourism









S Pagin

Acknowledgments: The Durham Region Discovery Guide was produced by The Regional Municipality of Durham in partnership with Strategic Content Labs. Layout and design by John Montgomery. Photography captured and processed by Ebti Nabag with production support from Nabil Shash. Professional talent provided by Sherrida Toronto. Inside front cover photography captured by Kirsten McGoey of Trinity Design Photography, Additional Photography provided by various photographers and partners with photo credit included. Print distribution provided by Toronto Life, CTM Media and through the Durham Tourism & Invest Durham partner network. All information contained in this publication is believed to be accurate and complete at the time of printing. The Regional Municipality of Durham assumes no liability for any damages or losses arising from any errors, omissions, or misinformation contained within any of the listings enclosed within this publication. As accessibility enhancements are determined by the business and not by The Regional Municipality of Durham, please contact the business directly for further clarification regarding any accessibility needs. Please note: The businesses and locations featured in this publication are only a small representation of the many tourism operators in Durham Region. Please enjoy your experiences responsibly.

If you require this information in accessible format please call **1-800-413-0017**







